

PAPAHĀNAUMOKUĀKEA Marine National Monument & World Heritage Site



National Marine Sanctuary Designation Status Update February 2, 2017







NATIONAL MARINE SANCTUARY SYSTEM



Mallows Bay

S 4 recommended alternatives:


- A) No sanctuary
- B) 18 sq. mi.
- C) 52 sq. mi. NOAA's preferred alternative
- D) 100 sq. nm

S Public comment period open until Mar 31, 2017

S 2 public meetings held in Maryland March 7 & 9, 2017



Mallows Bay



Papahānaumokuākea

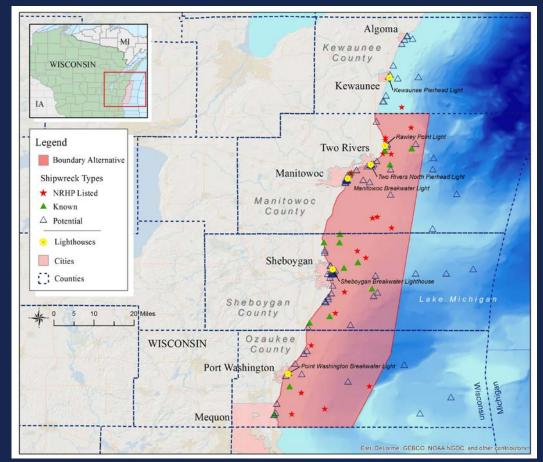
Wisconsin – Lake Michigan

S 2 recommended alternatives:

- A) 1,075 sq. mi., 37 known shipwrecks / 80 potential shipwrecks
- B) 1,260 sq. mi., 38 known shipwrecks / 95 potential shipwrecks

S Public comment period open until Mar 31, 2017

4 public meetings held inWisconsin March 13-16, 2017



 PAPAHĀNAUMOKUĀKEA

 Marine National Monument & World Heritage Site

Wisconsin – Lake Michigan










CNMI

Mariana Trench Marine National Monument

- Deepest known location in the world's oceans
- Largest mud volcanoes on the planet
- Only known pool of liquid sulfur on the planet
- Variety of chemosynthetic communities
- Apex predator based ecosystem









Mariana Trench Marine National Monument

• Established June 2009 by Presidential Proclamation under the Antiquities Act

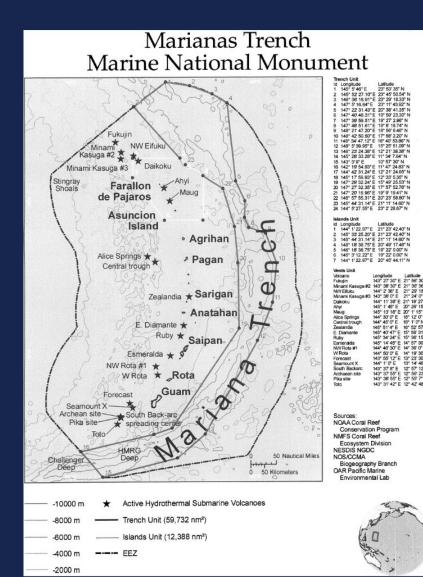
• Part of the Pacific Islands Monuments Program under the Pacific Island Regional Office (PIRO), NOAA Fisheries (NMFS), NOAA, Department of Commerce **and** the Pacific Islands Refuges and Monuments Office, National Wildlife Refuge System, U.S. Fish & Wildlife Service, Department of the Interior

• FWS and NOAA Fisheries Co(co?)-Manage in "consultation" with Department of Defense and treating the Government of CNMI as a "cooperating agency"

- Monument Advisory Council with representatives from NOAA, FWS, Government of CNMI, Department of Defense, and U.S. Coast Guard
- Islands Unit: Commercial fishing prohibited but noncommercial, subsistence, and traditional indigenous fishing is allowed



Mariana Trench Marine National Monument

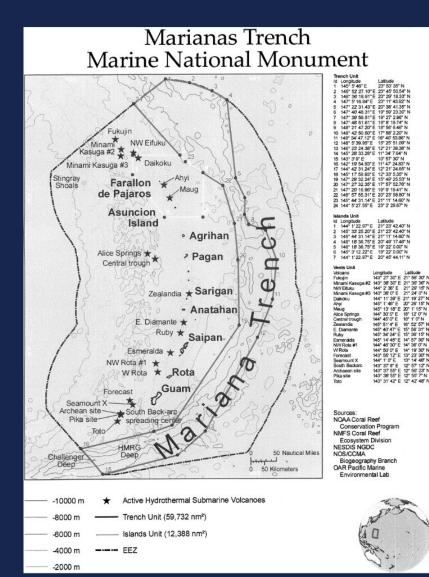


• Includes three distinct units encompassing 95,216 square miles (246,608 square kilometers):

- The Islands Unit comprising the waters and submerged lands of the three northernmost Marianas Islands out to approximately 50 nm (CNMI retains management authority for all three islands above the mean low water line)
- The Volcanic Unit comprising the submerged lands (but not water) within one (1) nautical mile of 21 designated volcanic sites
- The Trench Unit comprising the submerged lands (but not the water) stretching approximately 900 miles through the EEZ's of the U.S. territories of Guam and CNMI



Mariana Trench Marine National Monument



• Why did the boundaries and management structure turn out this way?:

- Large U.S. military presence on Guam
- Commercial fishing
- Divide between conservation organizations and local governments & communities

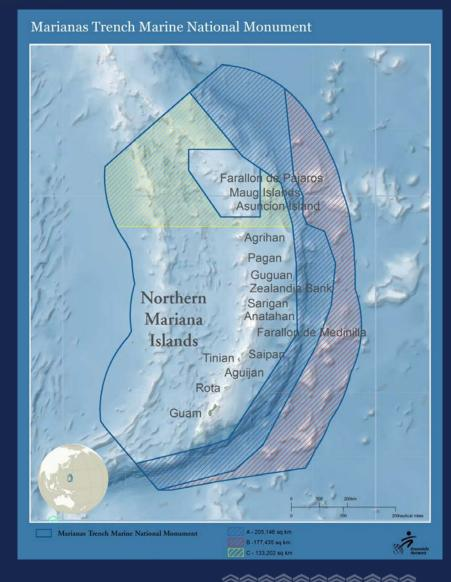


CNMI

S Drafted by PEW and Friends of the Marianas Trench

S Has support of CNMI Governor & Congressional representative

S After review by ONMS staff, nomination was determined to be worthy of further in-depth review



PAPAHĀNAUMOKUĀKEA Marine National Monument & World Heritage Site



Nomination highlights:



S Requests sanctuary management be conducted by local CNMI folks with funding from federal govt

- S Sanctuary not diminish any existing Monument protections
- Solution Monument should still exist with NMS overlay
- S Regulations should include exemptions for cultural practices







Questions?

